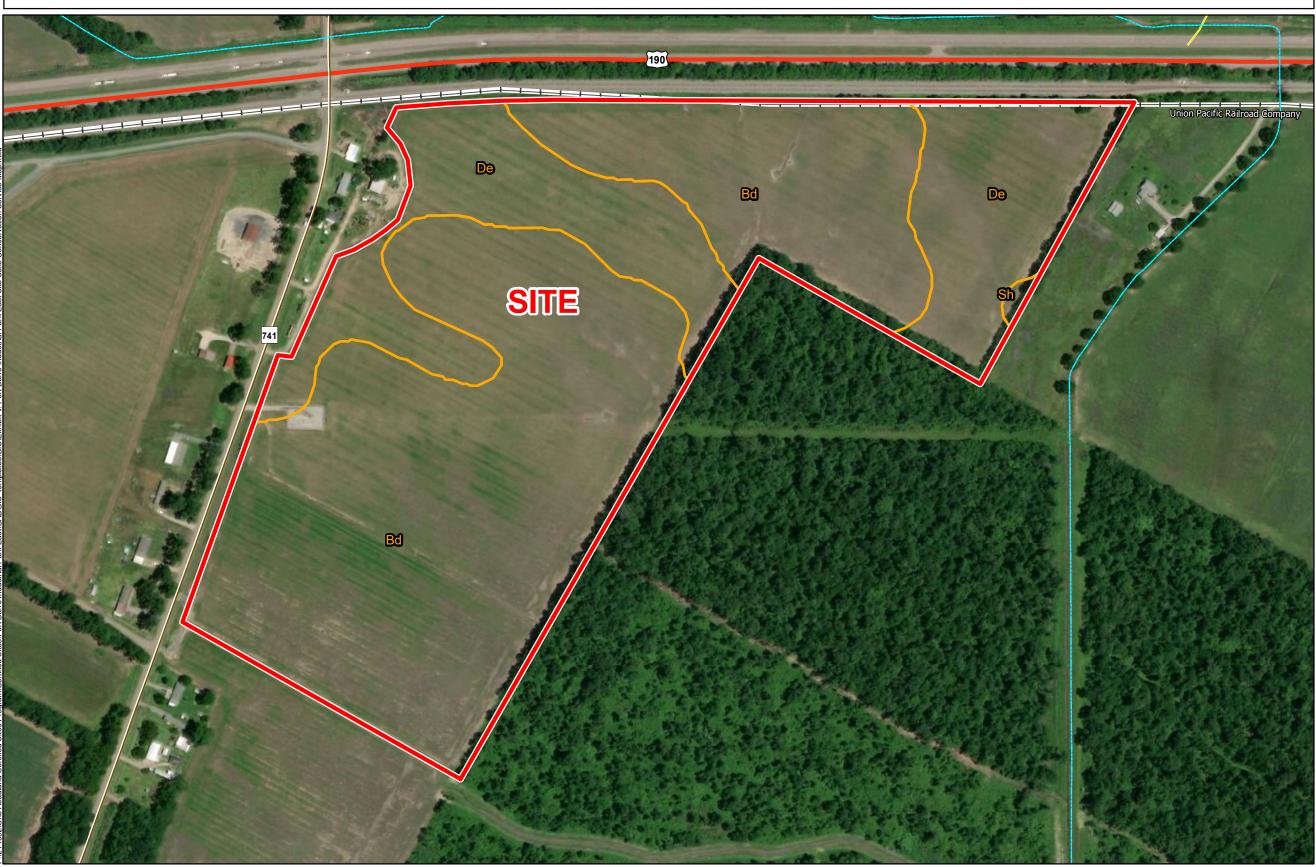
Exhibit V. Port Barre Industrial Park - East Site Soils Conservation Service Map



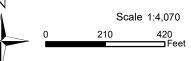


Port Barre Industrial Park - East Site Soils Conservation Service Map



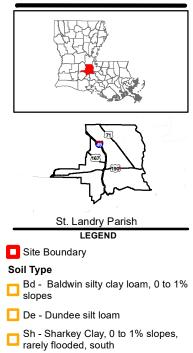
General Notes:

- No attempt has been made by CSRS, Inc. to verify site boundary, title, actual legal ownership, deed restrictions, servitudes, easements, or other burdens on the property, other than that furnished by the client or his representative.
 Transportation data from 2013 TIGER datasets via U.S. Census Bureau at ftp://ftp2.census.gov/geo/tiger/TIGER2013.
 Soils data from USDA SSURGO website: http://websoilsurvey.sc.egov.usda.gov/App/WebSoilSurvey.aspx.
 2015 aerial imagery from USDA-APFO National Agricultural Inventory Project (NAIP) and may not reflect current ground conditions.



Port Barre Industrial Park - East Site St. Landry Parish, LA

One Acadiana



- Existing Roadway
- US Highway
- Rural State Highway
- Local Roads
- -+ Railroad
- Canal or Ditch



Date:	3/19/2019
Project Number:	214002
Drawn By:	DWC
Checked By:	EEB

