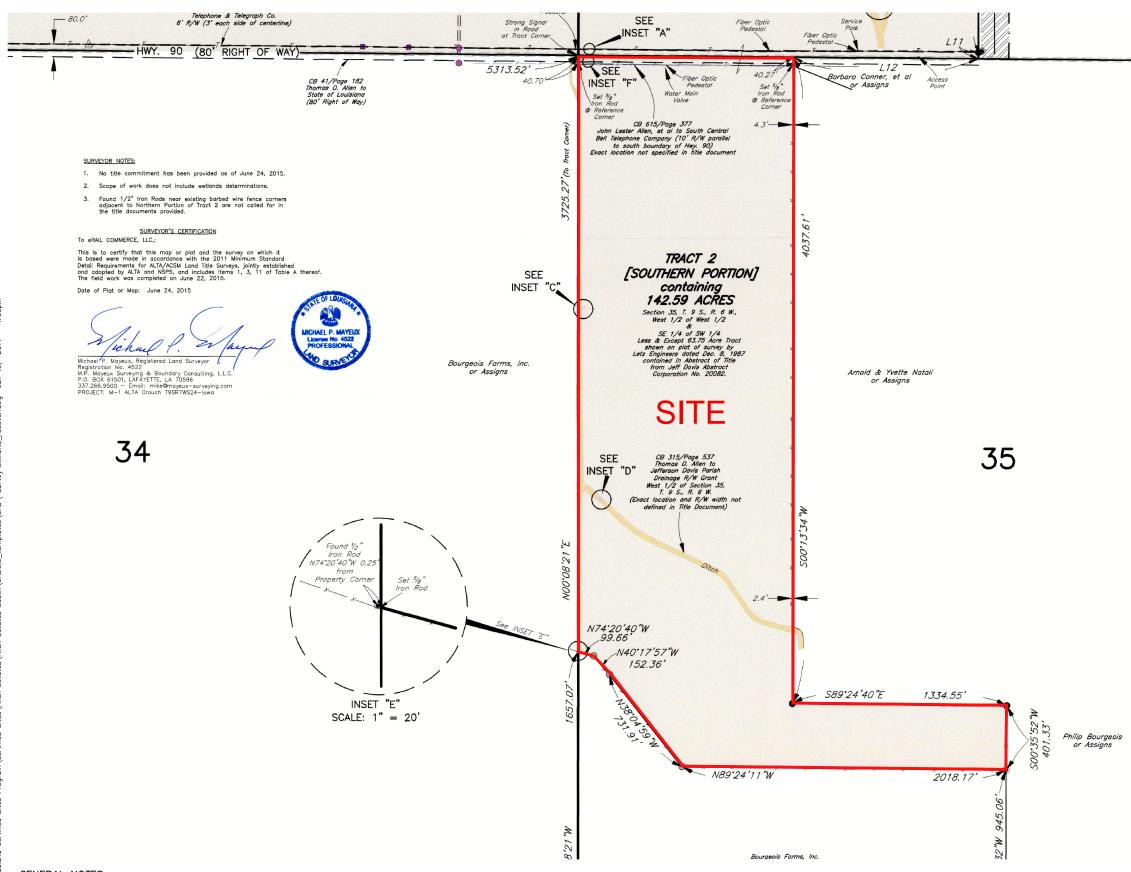
# Exhibit E. T.O. Allen Industrial Park South Property Boundary Exhibit





## T.O. Allen Industrial Park South Property Boundary Exhibit



### GENERAL NOTES:

No attempt has been made by CSRS, Inc. to verify title, actual legal ownership, deed restrictions, servitudes, easements, or other burdens on the property, other than that furnished by the client or his representative.

Depicted exhibit based on a ALTA/ACSM Land Title Survey by Mayeaux Surveying & Boundary Consulting, LLC dated June 24, 2015.

3. This exhibit is not a property boundary survey and is not intended to meet the Louisiana standards of practice for property boundary surveys. Bearings and distances of tracts were obtained from document referenced above. The coordinate system used is NAD83 Louisiana State Plane South (US feet). Coordinates were derived by overlaying the boundary on an aerial photograph and are within 100' of true location. Rights of Way, Easements, and Servitudes shown hereon have not been verified in the field by CSRS and any shown are for general locative information only.

5

	LINE TABLE				
	Line	Bearing	Distance		
	L1	S77°49'17"E	1143.59'		
	L2	S77°49'17"E	7.74'		
	L3	N00°15'25"E	273.00'		
	L4	S89°03'55"E	7.58'		
	L5	S00°15'25"W	274.51'		
	L6	S00°15'25"W	291.49'		
	L7	S89°03'55"E	357.00'		
	L8	S00°10'02"W	561.81'		
	L9	S89°08'00"E	787.27'		
-	L10	S00°02'46"W	1062.57'		
	L11	S00°02'46"W	40.10'		
	L12	N89°26'58"W	1152.16'		

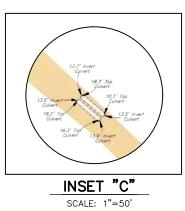


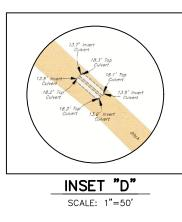
6767 Perkins Road Suite 200 Baton Rouge, LA 70808 Telephone: 225 769-0546 Fax: 225 767-0060 www.csrsonline.com

Proiec

## Allen Estates South Jefferson Davis Parish, LA







			Revisions
#	Date	Description	
			Key Plan
LEC	GEND		

SITE BOUNDARY (142.59 AC.)

Sheet Title

## **Property Boundary** Exhibit

Date:	November 2016
Project Number:	214002
Drawn By:	ТМК
Checked By:	JAY
Sheet:	