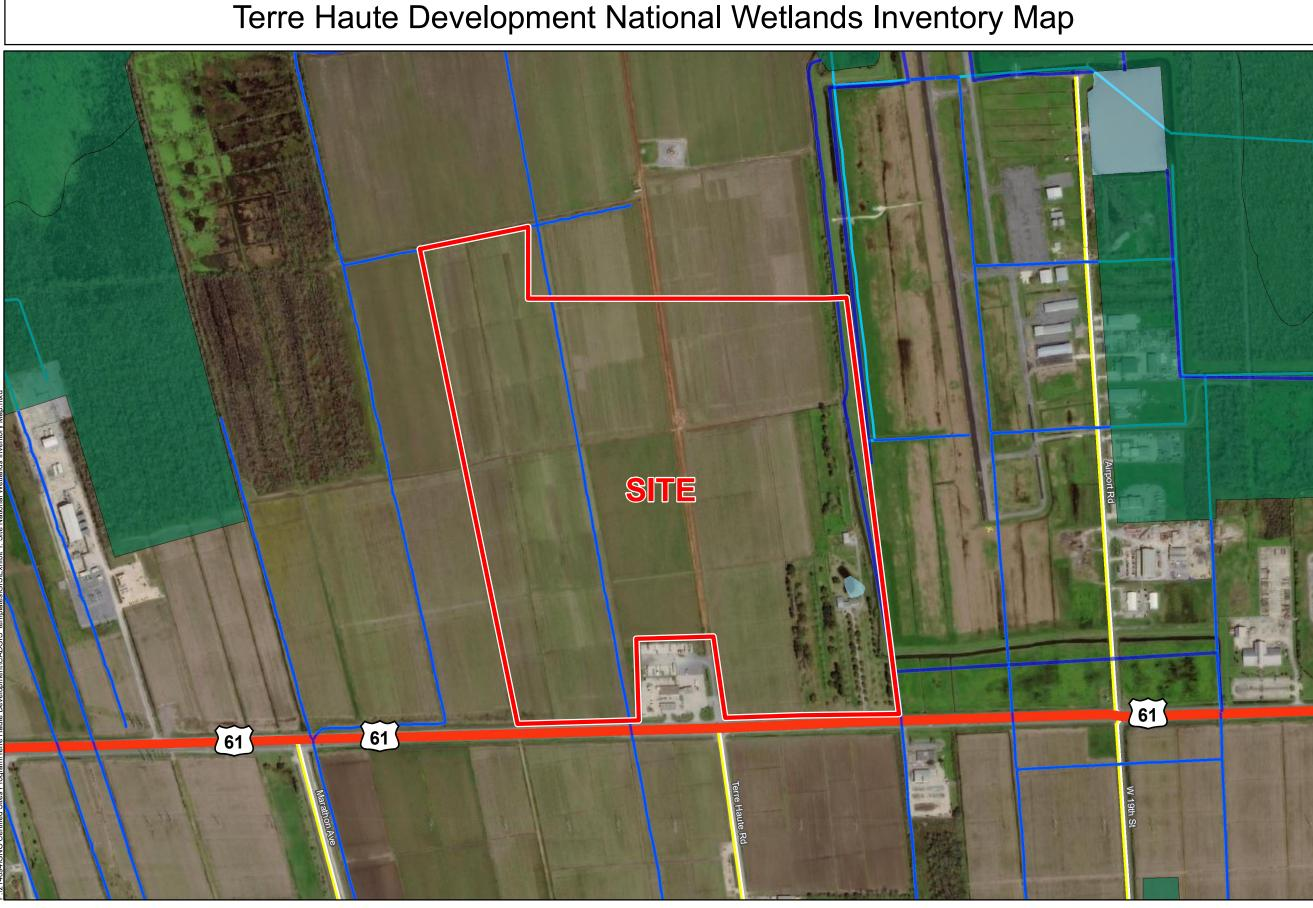


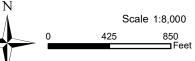
Exhibit Y. Terre Haute Development National Wetlands Inventory Map

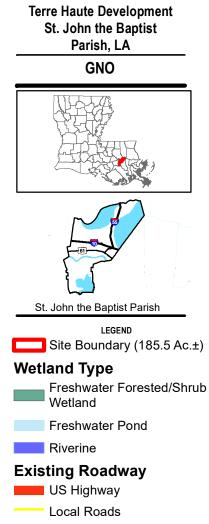




General Notes:

No attempt has been made by CSRS, Inc. to verify site boundary, title, actual legal ownership, deed restrictions, servitudes, easements, or other burdens on the property, other than that furnished by the client or his representative.
Transportation data from 2013 TIGER datasets via U.S. Census Bureau at ftp://ftp2.census.gov/geo/tiger/TIGER2013.
2015 aerial imagery from USDA-APFO National Agricultural Inventory Project (NAIP) and may not reflect current ground conditions.





Stream



Date:	2/11/2021
Project Number:	214094
Drawn By:	SEW
Checked By:	EEB

