

116 Jetport Road

116 Jetport Road, Pearl, Mississippi 39208

Property Features

- 15,000 SF
- 1.3 Acres
- Warehouse
- 2 Dock Doors; 1 Dock High & 1 Grade Level



For more information: Micah McCullough, CCIM, SIOR

601 981 6800 x301 • micah@ucrproperties.com Alex Wilson

601 981 6800 x304 • alex@ucrproperties.com

NO WARRANTY OR REPRESENTATION, EXPRESS OR IMPLIED, IS MADE AS TO THE ACCURACY OF THE INFORMATION CONTAINED HEREIN, AND THE SAME IS SUBMITTED SUBJECT TO ERRORS, OMISSIONS, CHANGE OF PRICE, RENTAL OR OTHER CONDITIONS, PRIOR SALE, LEASE OR FINANCING, OR WITHDRAWAL WITHOUT NOTICE, AND OF ANY SPECIAL LISTING CONDITIONS IMPOSED BY OUR PRINCIPALS NO WARRANTIES OR REPRESENTATIONS ARE MADE AS TO THE CONDITION OF THE PROPERTY OR ANY HAZARDS CONTAINED THEREIN ARE ANY TO BE IMPLIED.

NAI UCR Properties 660 Katherine Drive, Flowood, MS 39232 601 981 6800

For Sale

Jetport Drive



Property Summary

Sale Price: \$825,000

Lot Size: 1.3 Acres

Building Size: 15.000 SF

Grade Level Doors:

Dock High Doors:

Year Built: 1997

Zoning: WHD (Warehouse

District)

Office Size: 2,080 SF

Property Overview

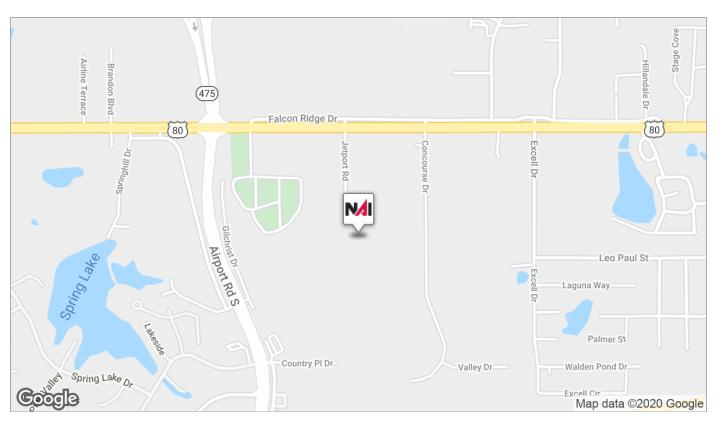
The subject property consists of a 15,000 SF metal-sided warehouse building on a 1.3 acre site. The building was constructed in 1997 and contains nearly 13,000 SF of warehouse space, 1 dock high door, 1 grade level door, 2,000+ SF of office space, kitchen, and a shop area near the front of the warehouse.

Location Overview

The property is located on Jetport Drive off Hwy 80 and less than 1.5 miles from Interstate 20. It is also less than 2 miles from the Jackson Evars International Airport.















Jetport Drive











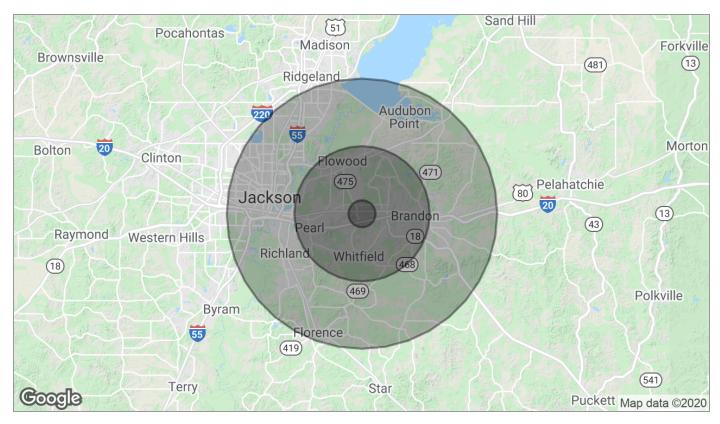
Jetport Drive





Demographics Map

Jetport Drive



Population	1 Mile	5 Miles	10 Miles
TOTAL POPULATION	2,857	42,596	118,529
MEDIAN AGE	32.7	37.1	36.2
MEDIAN AGE (MALE)	33.2	36.1	35.5
MEDIAN AGE (FEMALE)	33.6	38.4	37.1
Households & Income	1 Mile	5 Miles	10 Miles
TOTAL HOUSEHOLDS	1,142	16,626	45,421
# OF PERSONS PER HH	2.5	2.6	2.6
AVERAGE HH INCOME	\$68,371	\$75,575	\$72,092
AVERAGE HOUSE VALUE	\$180,949	\$177,460	\$172,429
Race	1 Mile	5 Miles	10 Miles
% WHITE	83.3%	79.2%	77.6%
% BLACK	14.1%	18.0%	19.0%
% ASIAN	1.7%	0.8%	1.2%
% HAWAIIAN	0.0%	0.0%	0.0%
% INDIAN	0.1%	0.1%	0.2%
% OTHER	0.1%	0.7%	0.9%
Ethnicity	1 Mile	5 Miles	10 Miles
% HISPANIC	1.5%	2.9%	2.9%

^{*} Demographic data derived from 2010 US Census

