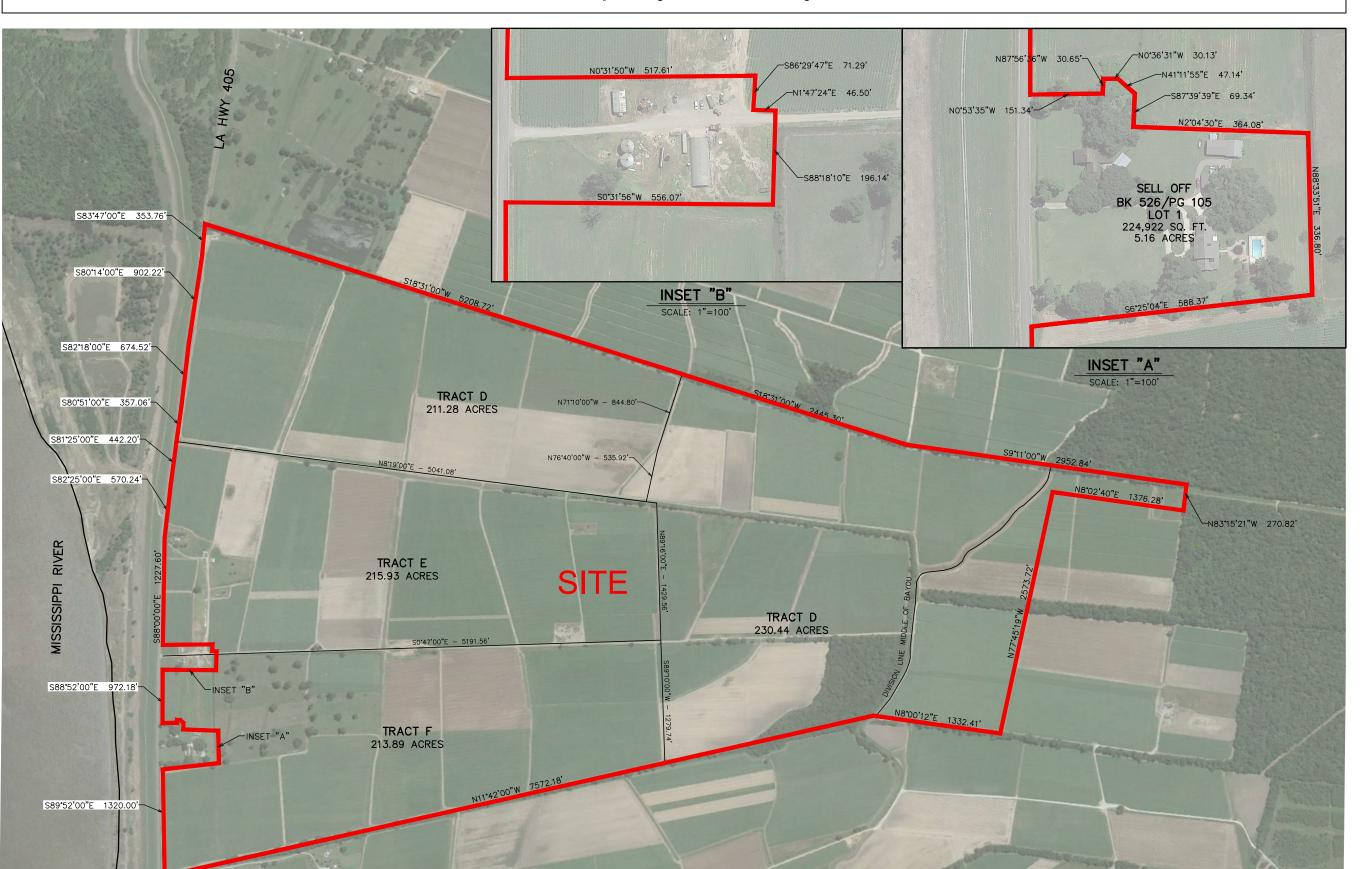
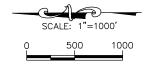
Claiborne Site Property Boundary Aerial Exhibit



Claiborne Site Iberville Parish, LA

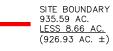
BRAC





		Revisions:
#	Date	Description
		Key Plan

LEGEND



Property Boundary Aerial Exhibit

Date:	January 25, 2016
Project Number:	212161
Drawn By:	JAY
Checked By:	JAY

GENERAL NOTES:

No attempt has been made by CSRS, Inc. to verify title, actual legal ownership, deed restrictions, servitudes, easements, or other burdens on the property, other than that furnished by the client or his representative.

Depicted exhibit based on a plan showing the subdivision of the front portion of Claiborne Plantation in Iberville Parish and Chatham Plantation is Ascension Parish, made by Frank H. Waddill, Civil Engineer, dated November 25, 1923
This is not a property boundary survey and is not intended to meet the Louisiana standards of practice for property boundary surveys. Bearings and distances of tracts were obtained from document referenced above.

The coordinate system used is NAD83 Louisiana State Plane South (US feet). Coordinates were derived by overlaying the boundary on an aerial photograph and are within 100' of true location.

02