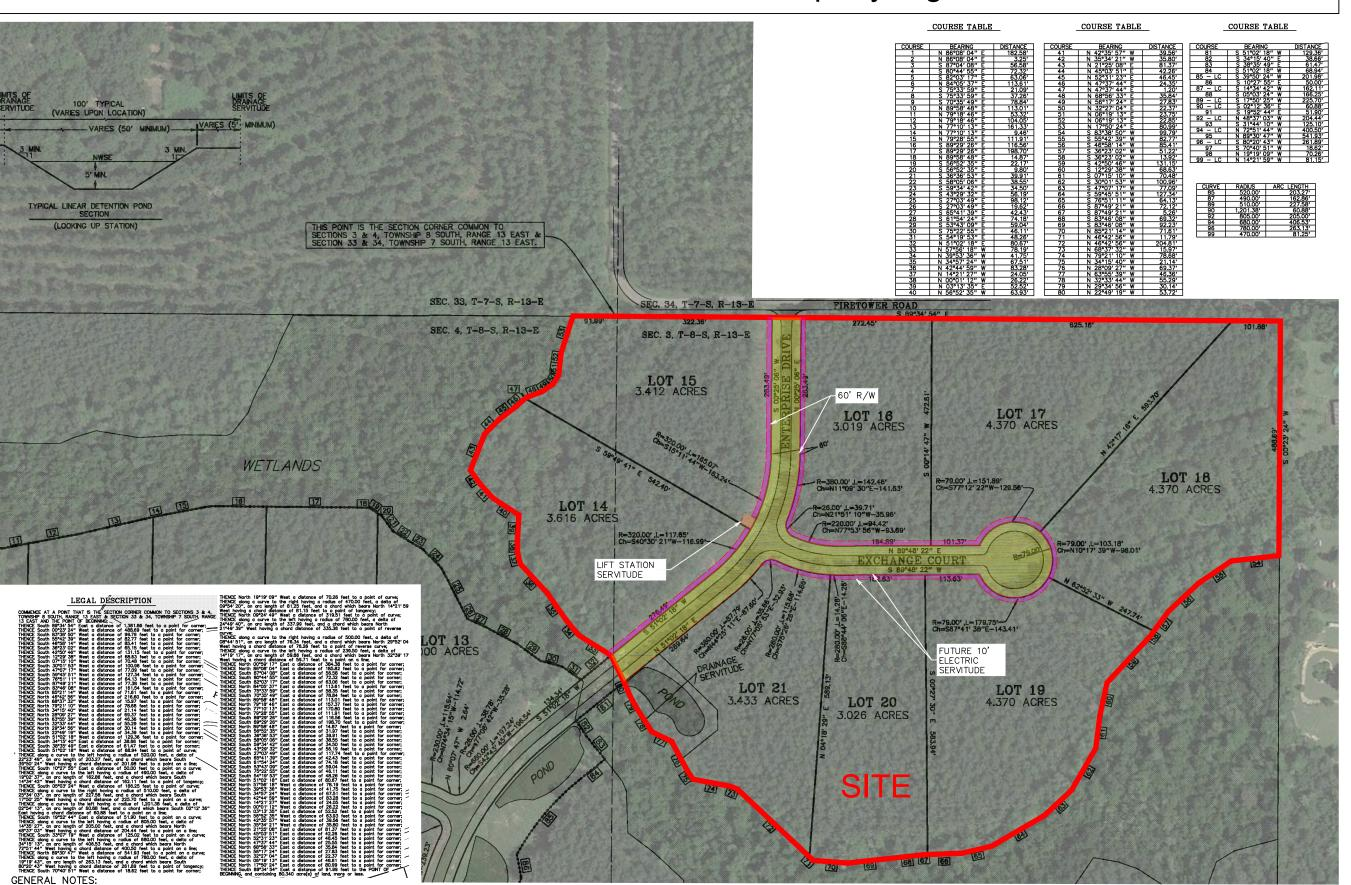
Exhibit G. Tamanend Business Park East Site Property Rights Exhibit





Tamanend Business Park East Site Property Rights Exhibit



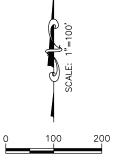
1AGINE SHAPE DELIVER 67 Perkins Road Suite 200 Baton Rouge, LA 70808

none: 225 769-0546 Fax: 225 767-0060 www.csrsonline.com

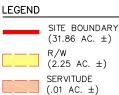
Tamanend East Site St. Tammany Parish, LA

St. Tammany Economic Development Foundation





| | | | Revisions: |
|---|------|-------------|------------|
| # | Date | Description | |
| | | | |
| | | | |
| | | | |
| | | | |
| | | | Key Plan: |
| | | | |



FUTURE ELECTRIC SERVITUDE (.59 AC. ±)

Property Rights Exhibit

| ate: | June 2016 |
|----------------|-----------|
| roject Number: | 214094 |
| rawn By: | TMK |
| hecked By: | JAY |
| heet: | |

- No attempt has been made by CSRS, Inc. to verify title, actual legal ownership, deed restrictions, servitudes, easements, or other burdens on the property, other than that furnished by the client or his representative.

 Depicted exhibit based on a preliminary survey of Tamanend Business Park Sections 3 & 4 T-8-S R-13-E, Greensburg Land District, St. Tammany Parish, Louisiana by Kelly J. McHugh & Assoc. dated July 23, 2014.
- This is not an official property boundary survey and is not intended to meet the Louisiana standards of practice for property boundary surveys. Bearings and distances of tracts were obtained from document referenced above.
- The coordinate system used is NAD83 Louisiana State Plane South (US feet). Coordinates were derived by overlaying the boundary on an aerial photograph and are within 100' of true location.
- Actual location and acreage of future electric servitude contingent on future servitude agreement with Cleco Power, LLC.

