

Exhibit Z. West Calcasieu Port Site FEMA 100 Year Flood Plain Fill Letter & Map

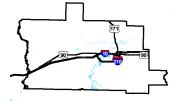


West Calcasieu Port Site FEMA 100 Year Flood Plain Fill Letter & Map

West Calcasieu Port Site Calcasieu Parish, LA







LEGEND

Site Boundary

Ground Elevation Contours

Flood Zone

AE (100-year with Base Flood Elevation)

X (area outside of 100-year)

Existing Roadway

- 4-Lane State Highway
- **Local Roads**
- Stream

Due to the site's coastal proximity, it is anticipated that any future improvements will be sufficiently flood-proofed or elevated in accordance with local ordinances. As a coastal port property, intended uses will unlikely require substantial fill material. **Base Flood Elevation 10'**

11 7 10

Key Site Points:

is located within Flood Zone AE.

- According to the effective FEMA FIRM panel, the entire site

The Base Flood Elevation for the site is 10 feet.

- 1. No attempt has been made by CSRS, Inc. to verify site boundary, title, actual legal ownership, deed restrictions, servitudes, easements, or other burdens on the property, other than that furnished by the client or his representative.

 2. Transportation data from 2013 TIGER datasets via U.S. Census Bureau at ftp://ftp2.census.gov/geo/tiger/TIGER2013.


 3. 2015 aerial imagery from USDA-APFO National Agricultural Inventory Project (NAIP) and may not reflect current ground conditions.

 4. Effective FIRM Flood data provided by FEMA Flood Map Service Center (msc.fema.gov), FIRM panel no. 22019C0630F effective 02/18/2011.

Site Details Appx. Site Size:


32.58 Ac. ± 32.58 Ac. ±







FIRM Panel No 22019C0630F Dated 02/18/2011



West Calcasieu Port Site FEMA 100 Year Flood Plain Fill Letter & Map

CSRS | BUILDING STRONGER, SMARTER COMMUNITIES TOGETHER.

CSRS INC

6767 Perkins Road, Suite 200 Baton Rouge, Louisiana 70808

> Phone: (225) 769-0546 Fax: (225) 767-0060

November 8, 2019

Mr. Gus Fontenot SWLA Economic Development Alliance 4310 Ryan Street Lake Charles, Louisiana 70605

Re. West Calcasieu Port Site Fill Letter CSRS Job No. 214135

Dear Mr. Fontenot:

According to the FEMA Digital Flood Insurance Rate Map (DFIRM) panel no. 22019C0630F of Calcasieu Parish, Louisiana, effective February 18, 2011, the West Calcasieu Port Site is located in Flood Zone "AE". In addition, according to the FEMA Effective DFIRM map provided on the LSU AgCenter website (http://maps.lsuagcenter.com), the site is located in Flood Zone "AE". The base flood elevation is 10 feet. The LiDAR contours downloaded from LSU's ATLAS site indicate that the site ranges in elevation from 1 foot to 5 feet, however, the majority of the developable property on the site is at elevation 4 feet.

Due to the site's coastal proximity, it is anticipated that any future improvements will be sufficiently flood-proofed or elevated in accordance with local ordinances. As a coastal port property, intended uses will unlikely require substantial fill material.

Thank you for the opportunity to assist you in this project. Should you have any questions or require additional information, feel free to contact me.

Sincerely,

CSRS. Inc.

Taylor M. Gravois, PE, PLS

TAYLOR M. GRAVOIS
REG. No. 33928
REGISTERED
PROFESSIONAL ENGINEER
IN
ENGINEERINITIAL