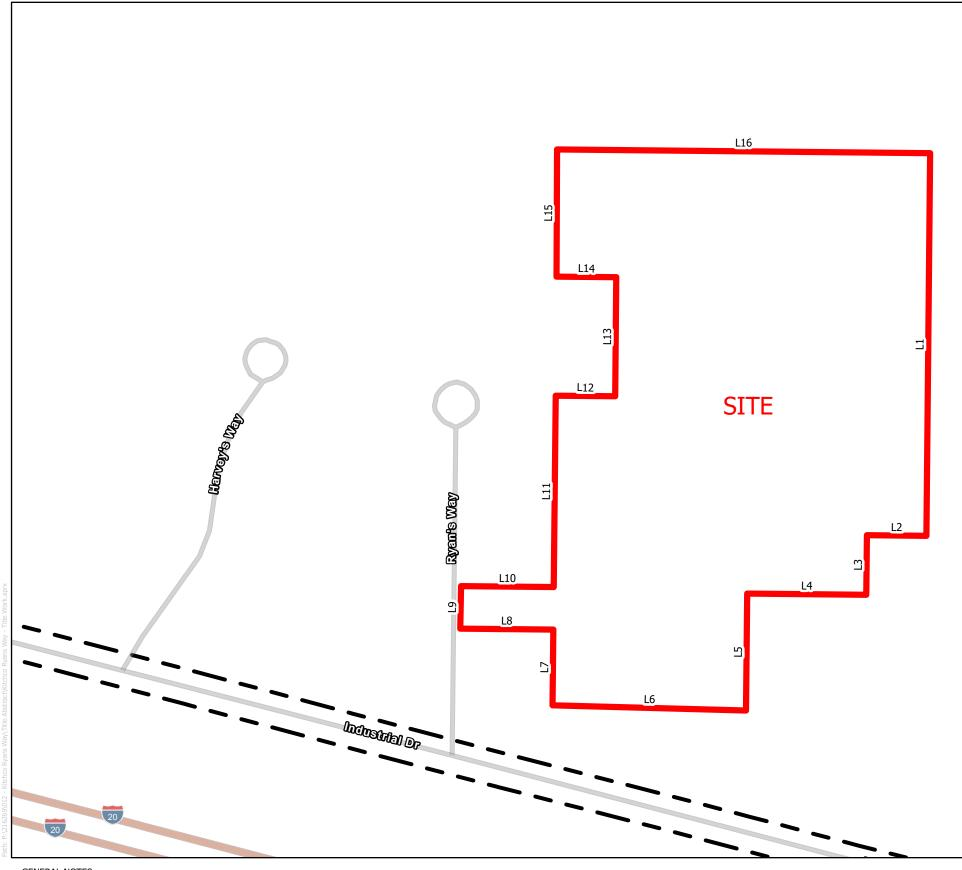


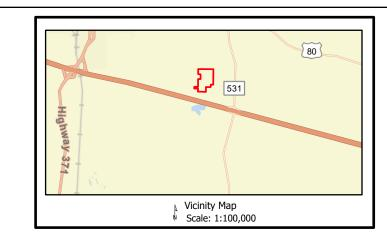
Exhibit D. Kitchco Ryans Way Property Boundary Exhibit





Kitchco Ryans Way Property Boundary Exhibit





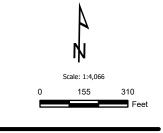
#	Direction	Length
L1	S0°00'22.97"E	1,349.49
L2	N89°59'58.07"W	209.88
L3	S0°00'47.07"W	209.91
L4	S89°59'49.68"W	419.82
L5	S0°01'23.51"W	412.49
L6	N89°00'04.09"W	682.64
L7	N0°03'02.65"E	267.13
L8	S89°59'47.42"W	328.23
L9	N0°33'03.56"E	150.05
L10	S89°57'13.65"E	326.67
L11	N0°00'59.26"E	674.89
L12	N89°59'00.33"E	209.83
L13	N0°00'11.12"W	419.77
L14	S89°59'42.66"W	210.78
L15	N0°18'53.92"W	448.68
L16	S89°59'18.53"E	1,315.43

Telephone: 225-831-2163

Kitchco Ryans Way Webster Parish, Louisiana

www.csrsinc.com





LEGEND

Site Boundary (51.46 Ac.±) Reference Roads

Property Boundary Exhibit

Date:	1/20/2022
Project Number:	214094
Drawn By:	WNT
Checked By:	
Sheet:	

- 1. No attempt has been made by CSRS, Inc. to verify title, actual legal ownership, deed restrictions, servitudes, easements, or other burdens on the property, other than that furnished by the client or their representatives.

 2. The depicted exhibit is based on the Webster Parish Clerk of Court Recordings researched from June 11, 1957 to December 30, 2004.
- 3. This exhibit is not a property boundary survey, and is not intended to meet the Louisiana standards of practice for property boundary surveys. Bearing and distances of tracts were obtained from documents referenced above.
- 4. The coordinate system used is NAD83 Louisiana State Plane North(US feet).

 5. Rights of Way, Easements, and Servitudes are shown hereon have not been verified in the field and any shown are for general locative information only.