Exhibit W. T.O. Allen Industrial Park North FEMA 100 Year Flood Plain Fill Letter & Map





T.O. Allen Industrial Park North 100 Year Flood Plain Fill Letter & Map



CSRS, INC. 6767 Perkins Road, Suite 200 Baton Rouge, Louisiana 70808

> Phone: (225) 769-0546 Fax: (225) 767-0060

November 28, 2016

Mr. Zach Hager One Acadiana 804 E. St. Mary Blvd. Lafayette, LA 70503

Re. Allen Estates North Site Flood Plain Fill Letter CSRS Job No. 214002

Dear Mr. Hager:

According to the FEMA Flood Insurance Rate Map (FIRM) panel no. 22053C0300C of Jefferson Davis Parish, Louisiana, effective 7/22/2010, the Allen Estates North property in Lacassine, Louisiana is located in Flood Zone "X". The LiDAR contours downloaded from LSU's ATLAS site indicate that the site ranges in elevation from 20 feet to 30 feet, however, the mean elevation of the developable property on the site is at elevation 26 feet.

No further action is needed to meet floodplain construction standards.

Thank you for the opportunity to assist you in this project. Should you have any questions or require additional information, feel free to contact me.

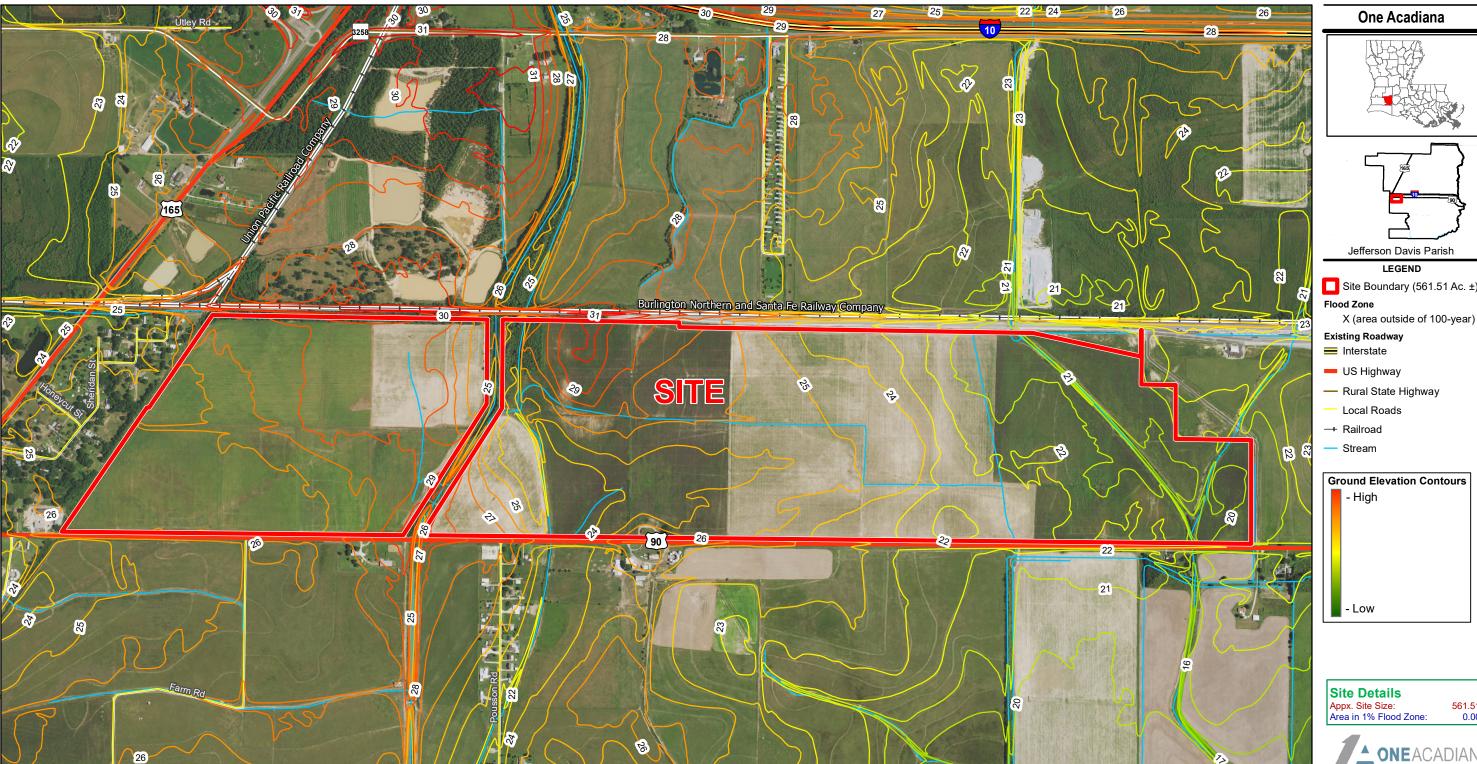
Sincerely,

CSRS, Inc.

Taylor M. Gravois, PE, PLS

TAYLOR M. GRAVOIS
REG. No. 33928
REGISTERED
PROFESSIONAL ENGINEER
IN
ENGINEERINITIAL

T.O. Allen Industrial Park North 100 Year Flood Plain Map




- 1. No attempt has been made by CSRS, Inc. to verify site boundary, title, actual legal ownership, deed restrictions, servitudes, easements, or other burdens on the property, other than that furnished by the client or his representative.

 2. Transportation data from 2013 TIGER datasets via U.S. Census Bureau at ftp://ftp2.census.gov/geo/tiger/TIGER2013.

 3. 2015 aerial imagery from USDA-APFO National Agricultural Inventory Project (NAIP) and may not reflect current ground conditions.

 4. Effective FIRM Flood data provided by FEMA Flood Map Service Center (msc.fema.gov), FIRM panel no. 22053C0300C effective 7/22/2010.

25



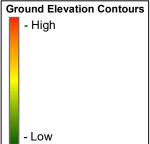
FEMA 100 Year Flood Map Allen Estates North Site Jefferson Davis Parish, LA





Jefferson Davis Parish

Site Boundary (561.51 Ac. ±)



561.51 Ac. ±



Date:	1/16/2017
Project Number:	214002
Drawn By:	TMK
Checked By:	JAY

