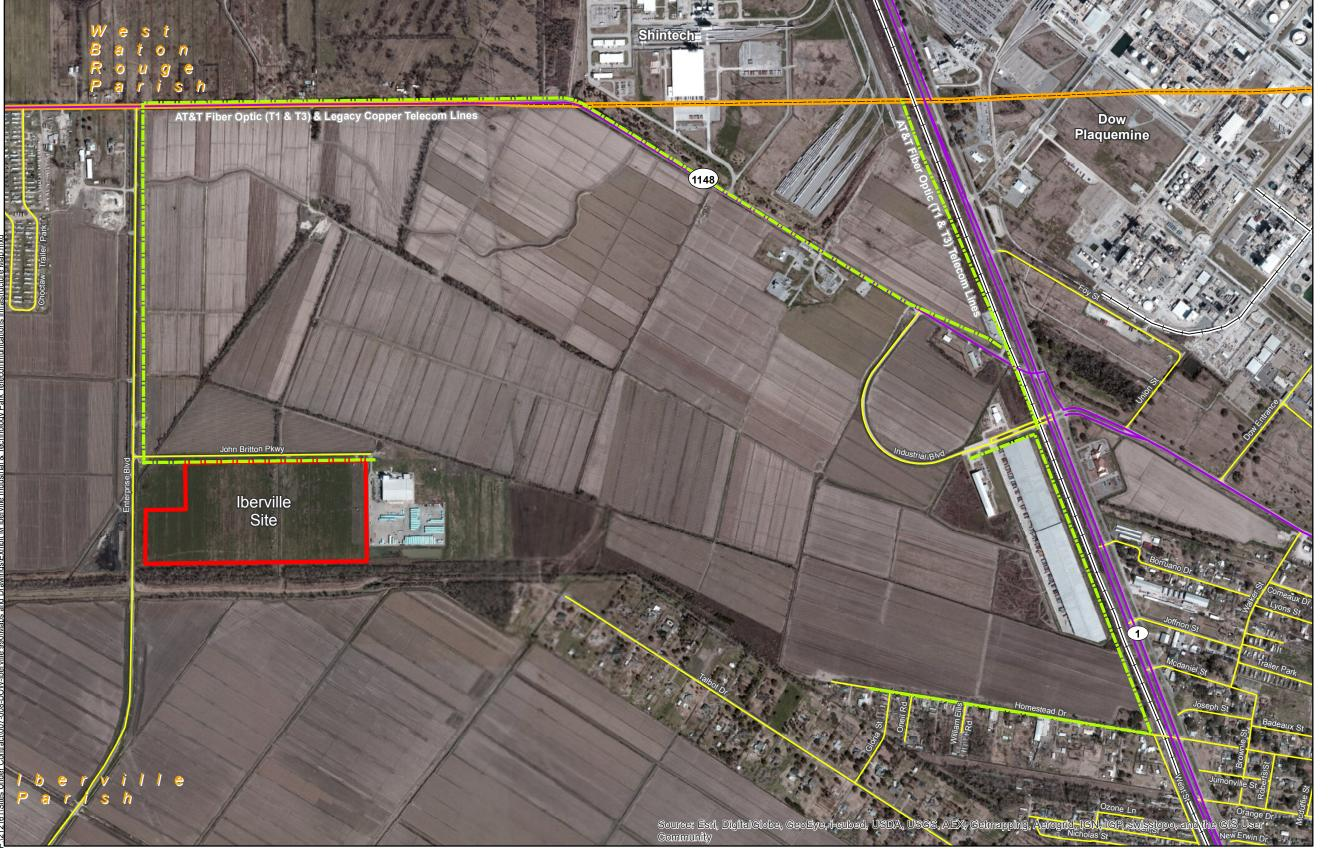

Exhibit M. Iberville Industrial & Technology Park Telecommunications Infrastructure Map

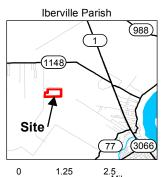


- 1. No attempt has been made by CSRS, Inc. to verify title, actual legal ownership, deed restrictions, servitudes, easements, or other burdens on the property, other than that furnished by the client or his representative.

 2. Railroad and Highway data obtained from 2013 TIGER datasets via U.S. Census Bureau at ftp://ftp2.census.gov/geo/tiger/TIGER2013.
- 3. Telecommunication information from Louisiana One Call and the AT & T.
- 4. Exact field location has not been determined by survey. The lines shown are an approximate representation only and may have been offset for depiction purposes.







AT&T Fiber Optic Cable (underground and above





Source: GIS features aquired from public domain state and federal data sources (LDOTD, GNIS, LOSCO, US Census Bureau).

Date:	11/26/2013
Project Number:	212161.20.008
Drawn By:	MMS
Checked By:	TMG

