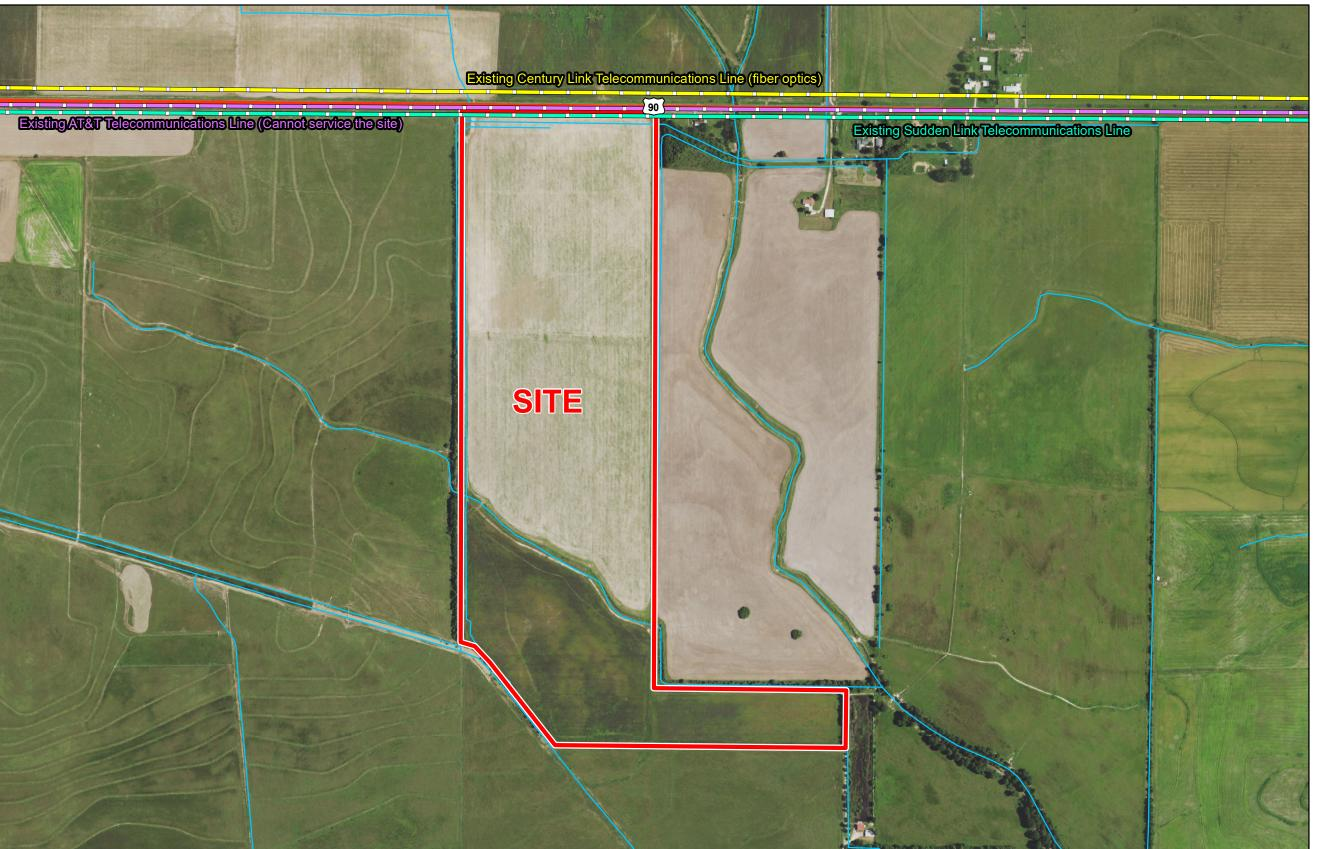
Exhibit O. T.O. Allen Industrial Park South Telecommunications Infrastructure Map





T.O. Allen Industrial Park South Telecommunications Infrastructure Map




- 1. No attempt has been made by CSRS, Inc. to verify site boundary, title, actual legal ownership, deed restrictions, servitudes, easements, or other burdens on the property, other than that furnished by the client or his representative.

 2. Transportation data from 2013 TIGER datasets via U.S. Census Bureau at ftp://ftp2.census.gov/geo/tiger/TIGER2013.

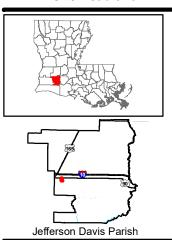
 3. Utility information from visual inspection and/or the individual utility operators. Exact field location has not been determined by survey. The lines shown are an approximate representation only and may have been offset for depiction purposes.

 4. 2015 aerial imagery from USDA-APFO National Agricultural Inventory Project (NAIP) and may not reflect current ground conditions.



Telecommunications Infrastructure Allen Estates South Site Jefferson Davis Parish, LA

One Acadiana



LEGEND

- Site Boundary (142.59 Ac. ±)
- Existing AT&T Telecommunications
- Existing Century Link Telecommunications Line (Fiber optics)
- Existing Sudden Link Telecommunciations

Existing Roadway

- US Highway
- Stream



Date:	1/19/2017
Project Number:	214002
Drawn By:	TMK
Checked By:	JAY

