



Exhibit BB. Girouard Site All Utilities Infrastructure Site Map

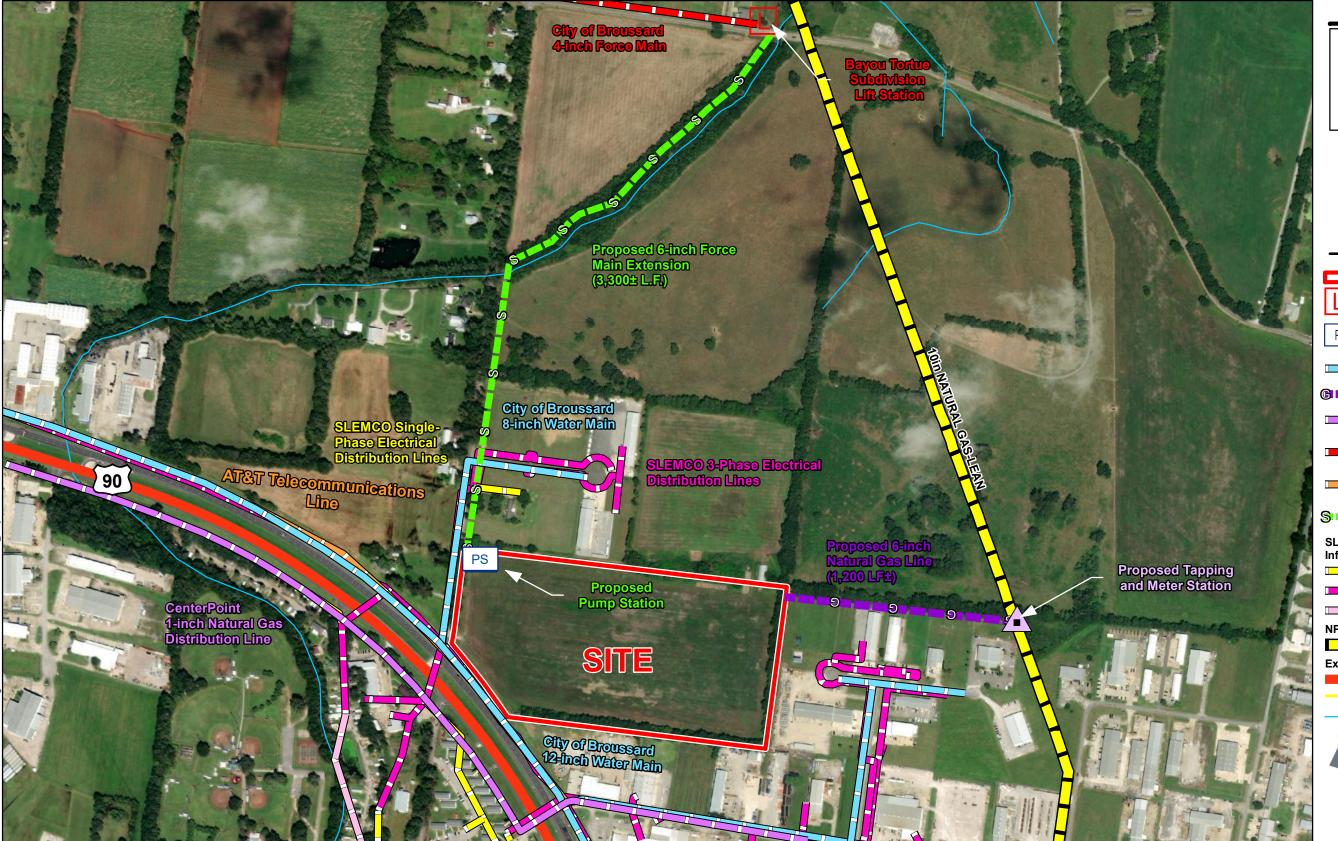








Girouard Site All Utilities Infrastructure Site Map



General Notes:

- 1. No attempt has been made by CSRS, Inc. to verify site boundary, title, actual legal ownership, deed restrictions, servitudes, easements, or other burdens on the property, other than that furnished by the client or his representative. 2. Transportation data from 2013 TIGER datasets via U.S. Census Bureau at ftp://ftp2.census.gov/geo/tiger/TIGER2013. 3. 2015 aerial imagery from USDA-APFO National Agricultural Inventory Project (NAIP) and may not reflect current ground conditions.

- 4. Utility information from visual inspection and/or the individual utility operators. Exact field location has not been determined by survey. The lines shown are an approximate representation only and may have been offset for depiction purposes.

Girouard Site Lafayette Parish, LA

One Acadiana



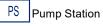


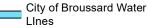
LEGEND

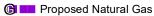
Site Boundary (31.42 Ac.±)

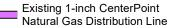


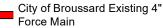
Bayou Tortue Lift Station













Proposed 6-inch Force Main Extension

SLEMCO Electrical Infrastructure

Single-Phase Distribution

3-Phase Distribution

V-Phase Distribution

NPMS Pipelines

NATURAL GAS-LEAN

Existing Roadway

US Highway

Local Roads



Date:	7/6/2021
Project Number:	214002
Drawn By:	SEW
Checked By:	EEB

