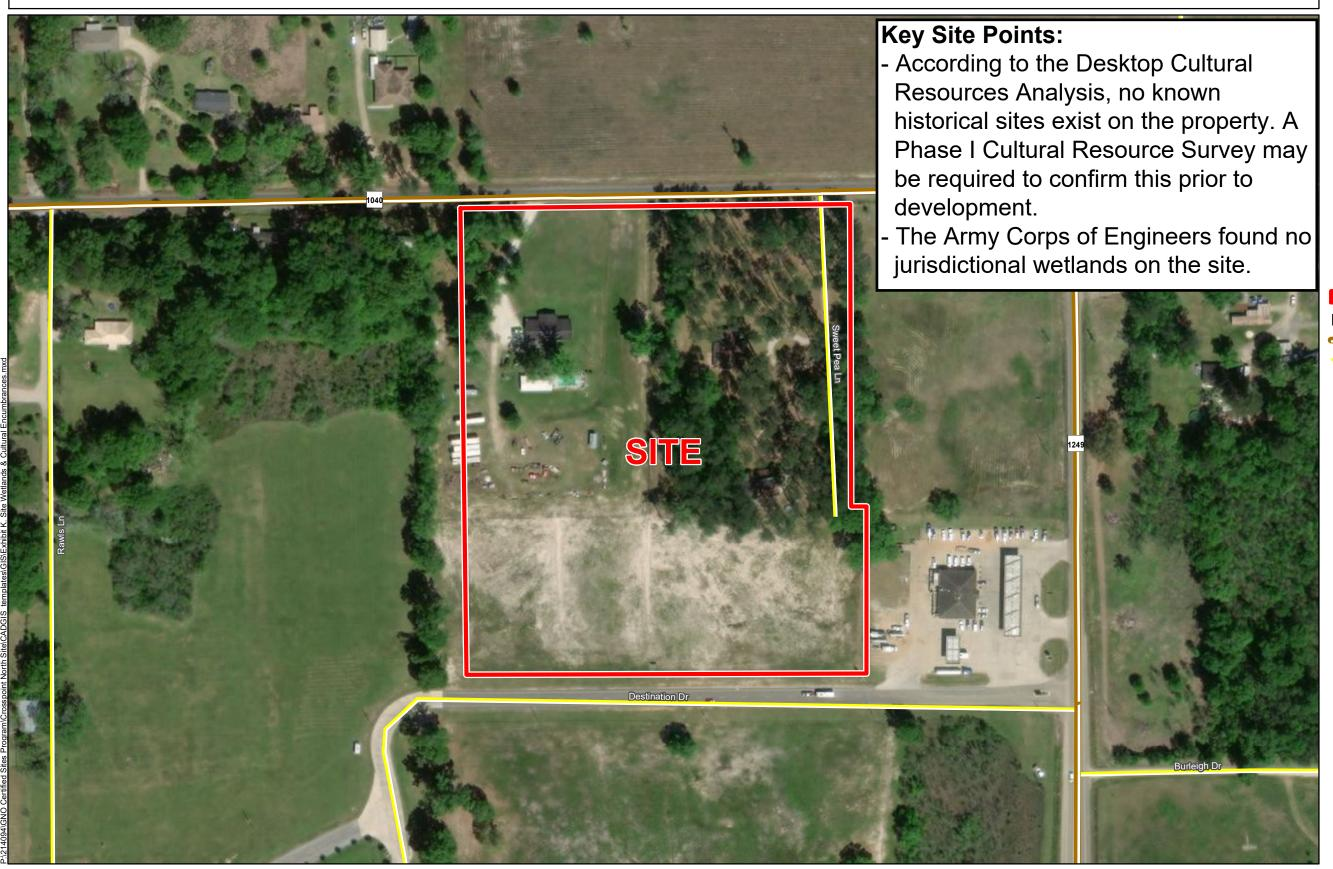


Exhibit K. Crosspoint North Site Wetlands & Cultural Encumbrances





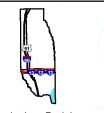
Crosspoint North Site Wetlands & Cultural Encumbrances Map



Crosspoint North Site Tangipahoa Parish, LA

GNO





Tangipahoa Parish

LEGEND

Site Boundary (12.74 Ac. ±)

Existing Roadway

Rural State Highway

Local Roads

Site Details


opx. Site Size: /etlands: ultural Area:

0.00 Ac. ± 0.00 Ac. ±

12.74 Ac. ±



Date:	2/11/2021
Project Number:	214094
Drawn By:	SEW
Checked By:	EEB



General Notes:

- 1. No attempt has been made by CSRS, Inc. to verify site boundary, title, actual legal ownership, deed restrictions, servitudes, easements, or other burdens on the property, other than that furnished by the client or his representative.
- 2. Transportation data from 2013 TIGER datasets via U.S. Census Bureau at ftp://ftp2.census.gov/geo/tiger/TIGER2013.
- 3. 2015 aerial imagery from USDA-APFO National Agricultural Inventory Project (NAIP) and may not reflect current ground conditions
- 4. Wetlands data provided by J.V. Burkes & Associates based on Wetland Determination Data Report conducted June 2020.
- 5. This exhibit is based on the Desktop Cultural Resources Analysis of the Proposed Crosspoint North Site near Hammond in Tangipahoa Parish, Louisiana conducted by TerraX dated April 1, 2020.