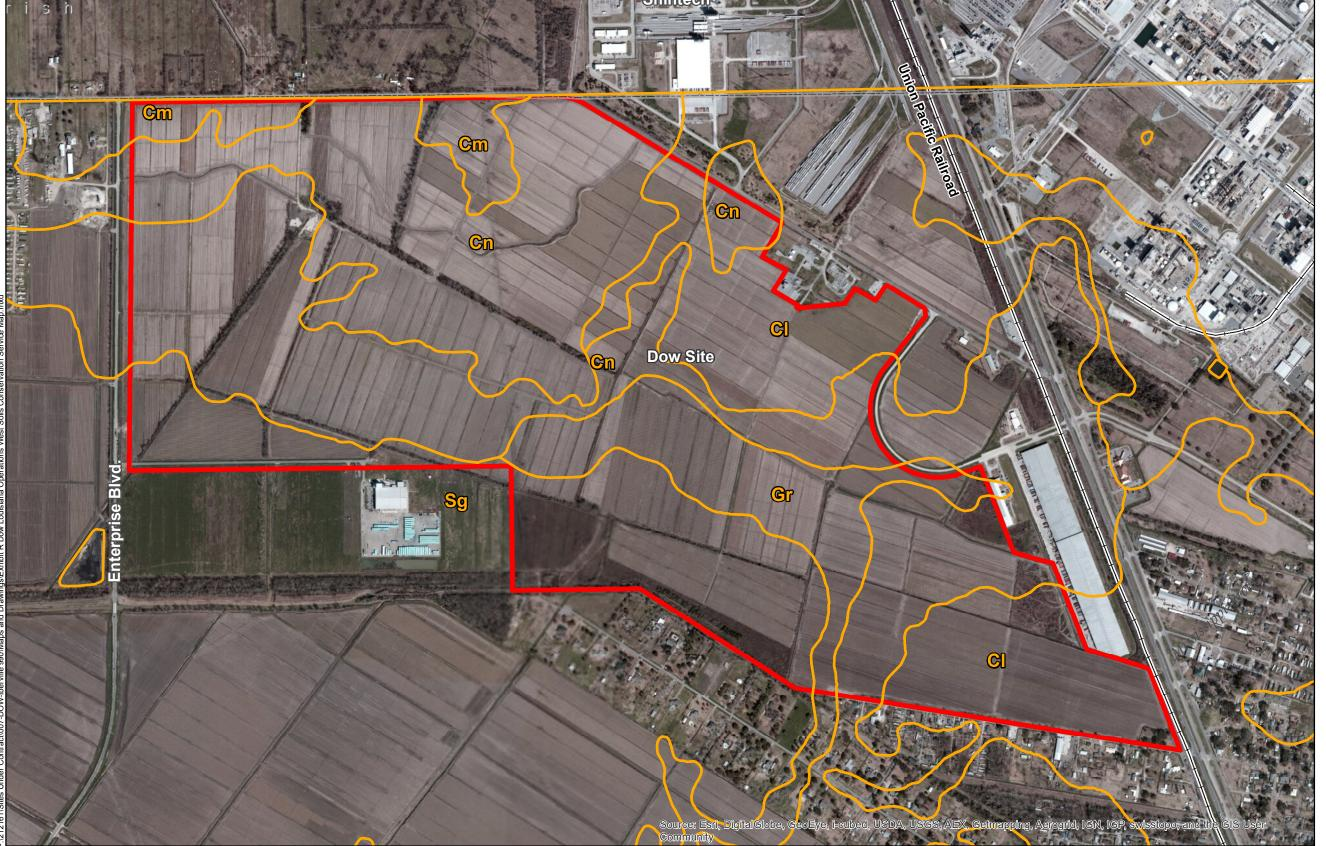

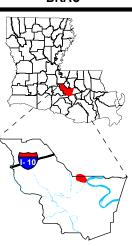
Exhibit S. Dow Louisiana Operations West Soils Conservation Service Map





Site Exhibit for **Dow Site** Iberville Parish, LA

BRAC



Legend

CI - Commerce Silt Loam

Commerce Silty Clay Loam

Cn - Convent Silt Loam

Gr - Gramercy Silty Clay Loam, 0-1% Slopes

Sg - Sharkey Clay

Dow Site

Baton Rouge Area Chamber。

Source: GIS features aquired from public domain state and federal data sources (LDOTD, GNIS, LOSCO, US Census Bureau).

Date:	11/16/2013
Project Number:	212161.20.007
Drawn By:	MMS
Checked By:	TMG



^{1.} No attempt has been made by CSRS, Inc. to verify title, actual legal ownership, deed restrictions, servitudes, easements, or other burdens on the property, other than that furnished by the client or his representative.

2. Soils data downloaded from USDA SSURGO website: http://websoilsurvey.sc.egov.usda.gov/App/WebSoilSurvey.aspx wss_SSA_LA047_soildb_US_2003_[2011-09-29].zip